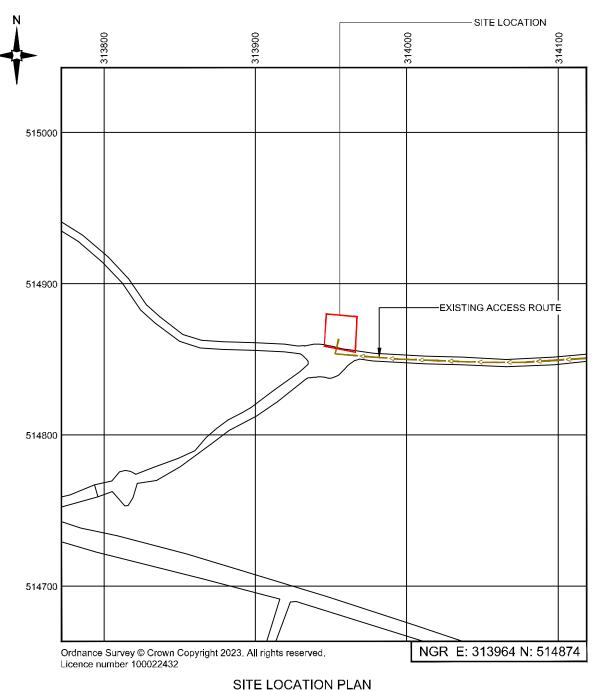
All rights reserved. © Crown Copyright licence no. 100022432

SITE AREA PLAN

1:25,000 0.5km



SITE PHOTOGRAPH



1:2500 ^{50m}



GOOGLE MAPS QR CODE

GOOGLE MAPS - https://goo.gl/maps/dkgW36ueTEFeVZ7e8

GOOGLE STREET VIEW - https://goo.gl/maps/MVgrTmz3m7Ksk9UHA

NOTES:

1. ALL DIMENSIONS IN MM UNLESS OTHERWISE NOTED.

APPLIACTION BOUNDARY: DIRECTIONS TO SITE:

From Lamplugh A5086 Head Southeast towards Sheriff's gate and continue onto West Road 1.1mi and Turn right onto Cauda Brow 0.7mi, Turn left on 351ft and then turn right on 4.0mi your destination will be on the Right.

ACCESS FROM PUBLIC HIGHWAY (UNCLASSIFIED)

PROPOSED ACCESS ROUTE

EXISTING ACCESS ROUTE

M002 MBNL SRN Planning M001 MBNL SRN Planning



Hutchison 3G UK Limited Green Park, 450 Longwaler Avenue Reading, RG30 3UR Tel: 01628 765 000 Fax: 01628 765 001

H3G Base Station Information line: 0845 6043000 Available 8am-8pm Monday to Friday

Design Consultant & Principal Contractor:



Unit 1 Maple Park, Low Fields Avenue, Leeds

Tel: 01133023550 e-mail: info@whptelecoms.com

ENNERDALE FOREST

Site ID:

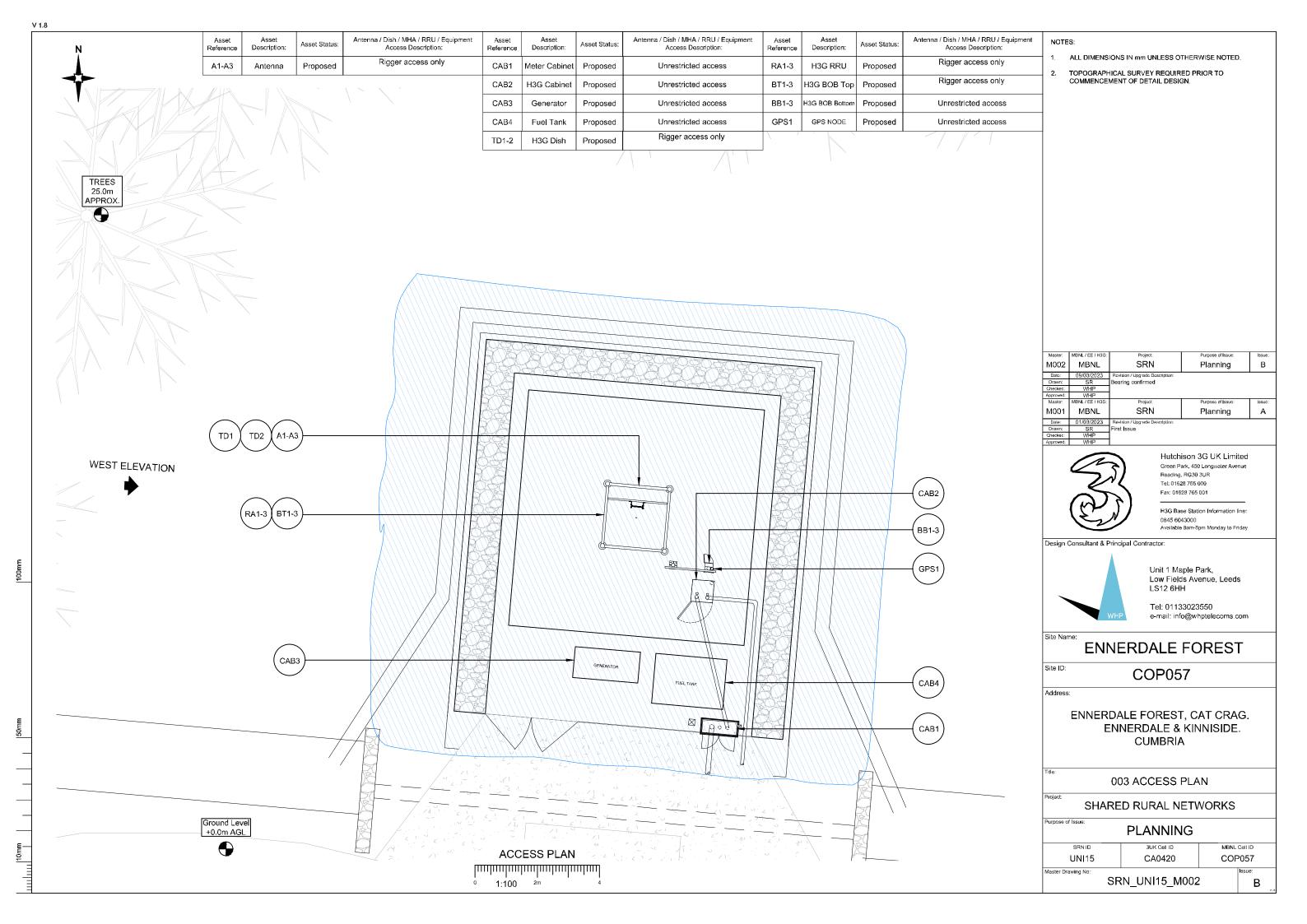
COP057

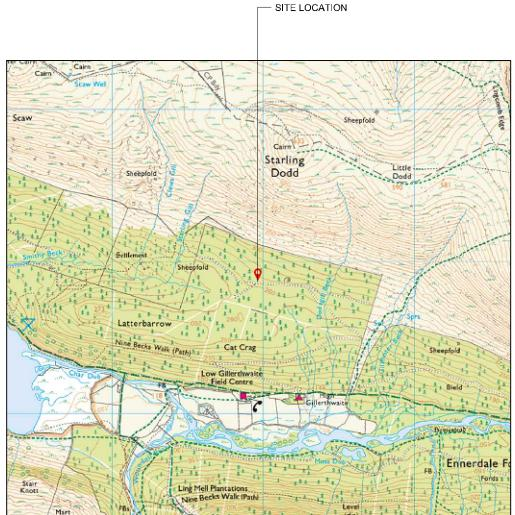
ENNERDALE FOREST, CAT CRAG. ENNERDALE & KINNISIDE. CUMBRIA

002A SITE LOCATION PLAN

SHARED RURAL NETWORKS

PLANNING MBNL Cell ID COP057 UNI15 CA0420 SRN_UNI15_M002 В





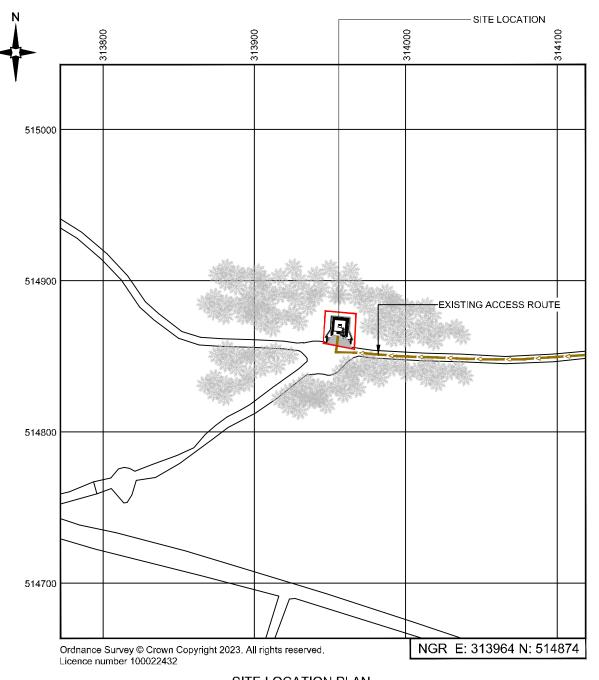
Reproduced by permission of Ordnance Survey on behalf of the Controller of Her Majesty's Stationery Office All rights reserved. © Crown Copyright licence no. 100022432

SITE AREA PLAN

1:25,000 0.5km



SITE PHOTOGRAPH



SITE LOCATION PLAN 1:2500 ^{50m}



GOOGLE MAPS QR CODE

GOOGLE MAPS - https://goo.gl/maps/dkgW36ueTEFeVZ7e8

GOOGLE STREET VIEW - https://goo.gl/maps/MVgrTmz3m7Ksk9UHA

NOTES:

1. ALL DIMENSIONS IN MM UNLESS OTHERWISE NOTED.

APPLIACTION BOUNDARY:

DIRECTIONS TO SITE:

From Lamplugh A5086 Head Southeast towards Sheriff's gate and continue onto West Road 1.1mi and Turn right onto Cauda Brow 0.7mi, Turn left on 351ft and then turn right on 4.0mi your destination will be on the Right.

ACCESS FROM PUBLIC HIGHWAY (UNCLASSIFIED)

PROPOSED ACCESS

EXISTING ACCESS

ROUTE

ROUTE

Master:	MBNL / EE / H3G:	Project:	Purpose of Issue:	Issue
M002	MBNL	SRN	Planning	В
Date:	09/03/2023	Revision / Upgrade Description:		
Drawn:	SR	Bearing confirmed		
Checkec:	WHP	-		
Approved:	WHP			
Master:	MBNL / EE / H3G:	Project:	Purpose of Issue:	Issue
M001	MBNL	SRN	Planning	A
Date:	01/03/2023	Revision / Upgrade Description:		
Drawn:	\$R	First Issue		
Checker:	WHP	I		



Hutchison 3G UK Limited Green Park, 450 Longwater Avenue Reading, RG30 3UR Tel: 01628 765 000

Available 8am-8pm Monday to Friday

Design Consultant & Principal Contractor:



Unit 1 Maple Park, Low Fields Avenue, Leeds LS12 6HH

Tel: 01133023550 e-mail: info@whptelecoms.com

ENNERDALE FOREST

Site ID:

COP057

Address:

ENNERDALE FOREST, CAT CRAG. ENNERDALE & KINNISIDE. CUMBRIA

004A APPLICATION SITE BOUNDARY PLAN

SHARED RURAL NETWORKS

PLANNING MBNL Cell ID CA0420 UNI15 COP057 SRN_UNI15_M002

